

TANKET

OWNER Capitol Crossing III LLC and Capitol Crossing IV LLC

Capitol Crossing Center Block SECOND STAGE PUD APPLICATION SUPPLEMENTAL PREHEARING SUBMISSION

DATE September 29, 2021

LAND USE COUNSEL HOLLAND & KNIGHT

ennead

ANDSCAPE ARCHITECT TERRAIN WORK

TRAFFIC CONSULTANT Wells and Associates

CIVIL ENGINEER LANGAN

Table of Contents

O General

0-01	Cover Page
0-02	Table of Content

1 Context & Development Data

- 1-01 Context and Aerial Photo View from North 1-02 **Overall PUD Site Area** 1-03 Illustrative Site Plan
- 1-04 Building Height, Area & Use Diagram
- Capitol Crossing Aerial Photo 1-05
- Capitol Crossing Context Images 1-06
- 1-07 Capitol Crossing Context Images
- 1-08 Site Plan
- 1-09 Development Data and Zoning
- 1-10 Center Block Program Areas
- 1-11 Aerial of Center Block and Context
- 1-12 Overall PUD Site Plan
- 1-13 **PUD** Circulation Plan
- 1-14 Center Block Site Plan
- 1-15 **Detailed Site Plan**
- 1-16 Court Diagrams
- 1-17 LEED Scorecard for CCIII (Residential)
- 1-18 LEED Scorecard for CCIV (Hotel)

2 Images and Overall Elevations

- 2-01 Aerial
- 2-02 Image 1- Overall from Residential
- Image 2- Residential 2-03
- Image 3- Overall from Hotel 2-04
- Image 4- Hotel Southeast Corner 2-05
- Image 5- Hotel Southwest Corner 2-06
- 2-07 Image 6- North from Pedestrian Way
- Image 7- 2nd & F St Looking North 2-08
- 2-09 Image 8- Hotel South Elevation Close-up
- Image 9- Residential Nth Elevation Close-up 2-10

3 CCIII & CCIV- Plans

- Podium Plan L1- Ground Floor 3-01
- 3-02 Podium Plan-Second Floor
- Overall Plan L3- Third Floor 3-03
- 3-04 **Overall Plans- Fourth- Sixth Floors**
- 3-05 Overall Plan-Seventh Floor
- 3-06 **Overall Plans- Eighth-Tenth Floors**
- Overall Plan- Eleventh Floor 3-07
- 3-08 **Overall Plan-Twelfth Floor**
- Overall Plan- Roof Plan 3-09
- 3-10 Overall Plan-Penthouse Floor Plan

4 CCIII & CCIV Overall Elevations

- 4-01 Overall Projected North Elevation
- 4-02 **Overall Projected East Elevation**
- 4-03 **Overall Projected South Elevation**
- 4-04 **Overall Projected West Elevation**
- 4-05 Residential and Podium South Elevation
- Hotel Projected North Elevation 4-06

5 CCIII & CCIV Wall Systems

- 5-01 Exterior Details- Podium North Lobby
- 5-02 Exterior Details- Podium South Lobby
- 5-03 Exterior Details- Podium East- 2nd Avenue (South End)
- 5-04 Exterior Details- Podium East- 2nd Avenue (North End)
- 5-05 Exterior Details- Residential - Wall Type 1
- 5-06 Exterior Details- Residential- Wall Type 2
- 5-07 Exterior Details- Residential- Wall Type 1 with Balcony
- 5-08 Exterior Details- Residential- Wall Type 1 with Juliet Balcony
- 5-09 Exterior Details- Hotel- Wall Type 1 (Typical)
- 5-10 Exterior Details- Hotel- Wall Type1(L2 & Podium)

6 CCIII & CCIV Building Materials

- 6-01 **Building Materials- Podium**
- 6-02 **Building Materials- Residential**
- **Building Materials-Hotel** 6-03

7 CCIII & CCIV Building Sections

- 7-01 Residential & Hotel North-South Section
- 7-02 Residential & Hotel East- West Section
- 7-03 Hotel East- West Section
- 7-04 Enlarged Section-Residential Penthouse
- 7-05 Enlarged Section-Hotel Roof Setback

8 CCIV & CCIV Signage

- 8-01 Residential & Podium North Eleva nage 8-02 Residential & Podium South Elevation Signage
- 8-03 Signage Examples

9 Approved Below-Grade Garage Plans

9-01 Garage level PO 9-02 Garage Level P1

10 Landscape Drawings

ati	or	าธ	iig-

10-01	Overall Landscape Site Plan
10-02	Landscape Plan- Terrace Level 2
10-03	Materials & Planting- Terrace Level 2
10-04	Landscape Elevation- Terrace Level 2
10-05	Landscape View- Terrace Level 2
10-06	Landscape Plan- Terrace Level 3
10-07	Materials and Planting- Terrace Level 3
10-08	Landscape Elevation- Terrace Level 3
10-09	Landscape View- Terrace Level 3
10-10	Landscape Plan - Residential Roof
10-11	Materials and Planting- Residential Roof
10-12	Landscape Elevation- Residential Roof
10-13	Landscape View- Residential Roof
10-14	Landscape View Residential Roof
10-15	Landscape Plan- Hotel Roof
10-16	Materials and Planting- Hotel Roof
10-17	Landscape Elevation-Hotel Roof
10-18	Landscape View - Hotel Roof
10-19	Landscape View- Hotel Roof
10-20	Landscape Approved Streetscape and Tr
10-21	Landscape Approved Planter

11 Civil Drawings

1-01	Existing Site and Utility Plan
1-02	Civil Site Layout Plan
1-03	Site Circulation Plan
1-04	Site Grading Plan
1-05	Soil Erosion and Sediment Control Details

ees

1-0: Context & Development Data

Capitol Crossing III LLC and Capitol Crossing IV LLC: Square 566, Lots 861-862 (part of Record Lot 50)

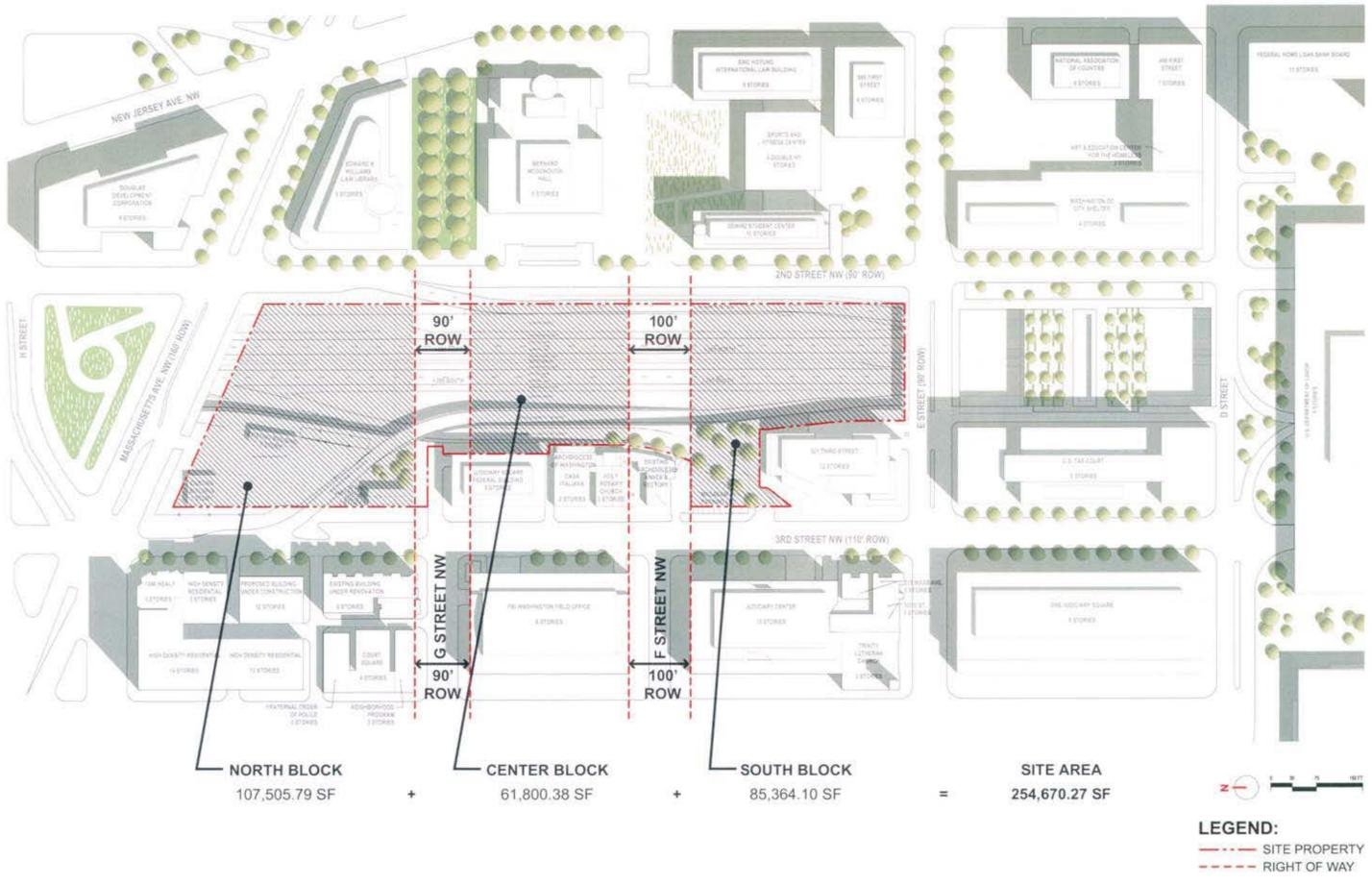


Context and Aerial Photo View from North

PUD Stage II Filing: Capitol Crossing III LLC and Capitol Crossing IV LLC: Square 566, Lots 861-862 (part of Record Lot 50)

Excerpt From Approved PUD (08-34)



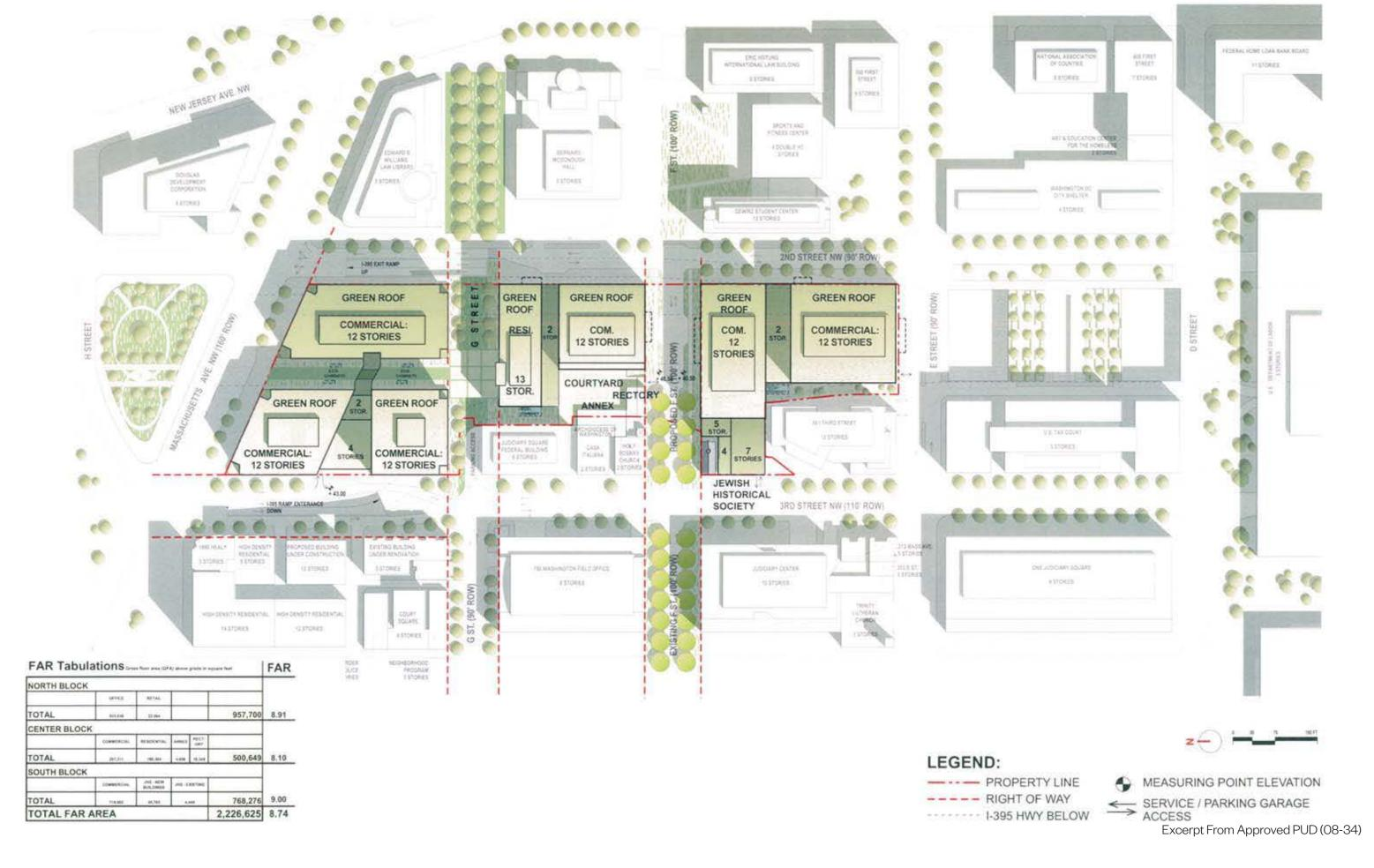


Overall PUD Site Area

PUD Stage II Filing: Capitol Crossing III LLC and Capitol Crossing IV LLC: Square 566, Lots 861-862 (part of Record Lot 50)

Excerpt From Approved PUD (08-34)

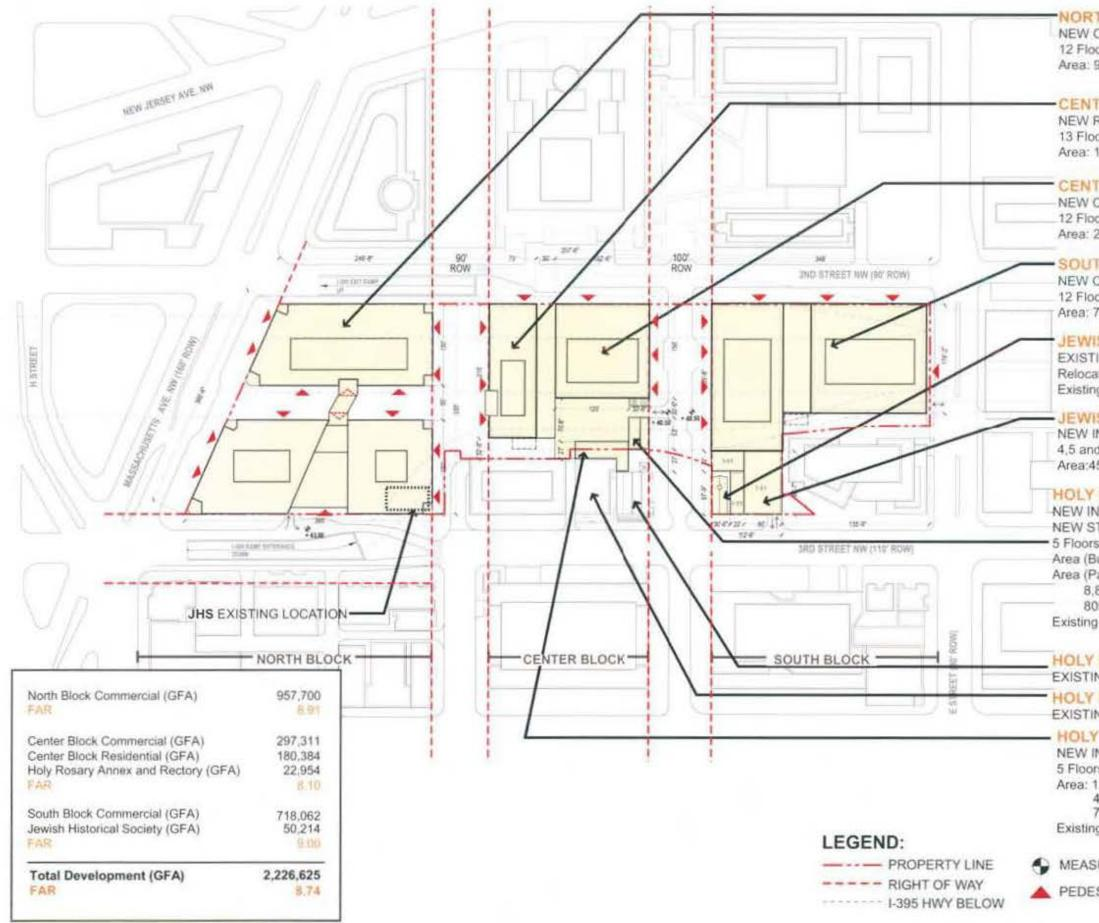




Illustrative Site Plan

PUD Stage II Filing: Capitol Crossing III LLC and Capitol Crossing IV LLC: Square 566, Lots 861-862 (part of Record Lot 50)





Building Height, Area, and Use Diagram

PUD Stage II Filing: Capitol Crossing III LLC and Capitol Crossing IV LLC: Square 566, Lots 861-862 (part of Record Lot 50)

NORTH BLOCK

NEW COMMERCIAL BUILDING 12 Floors / 130'-00" Bldg. Ht. Area: 957,700 GFA

CENTER BLOCK RESIDENTIAL

NEW RESIDENTIAL BUILDING 13 Floors / 130'-00" Bidg. Ht. Area: 180,384 GFA

CENTER BLOCK

NEW COMMERCIAL BUILDING 12 Floors / 130'-00" Bldg. Ht. Area: 297,311 GFA

SOUTH BLOCK

NEW COMMERCIAL BUILDING 12 Floors / 130'-00" Bidg. Ht. Area: 768,276 GFA → NOTE: PURSUANT TO Z.C. ORDER NO. 08-34K, THE COMMERCIAL BUILDING WAS APPROVED TO CONTAIN OFFICE, HOTEL AND/ OR EDUCATIONAL USES, IN ADDITION TO RETAIL

JEWISH HISTORICAL SOCIETY (JHS)

EXISTING INSTITUTIONAL BUILDING Relocated from NE corner of 3rd St. & G St. Existing Area: 1,483 SF x 3 floors = 4,449 GFA

JEWISH HISTORICAL SOCIETY

NEW INSTITUTIONAL BUILDINGS 4,5 and 7 Floors Area:45,765 GFA

HOLY ROSARY RECTORY

NEW INSTITUTIONAL BUILDING NEW STRUCTURED PARKING 5 Floors / 50'-00 Bldg. Ht. Area (Building): 9,486 GFA Area (Parking): 9,667 GFA 8,862 inside property line 805 outside property line Existing building in F St. ROW

HOLY ROSARY CHURCH

EXISTING BUILDING - not in PUD.

HOLY ROSARY / CASA ITALIANA

EXISTING BUILDING - not in PUD

HOLY ROSARY ANNEX

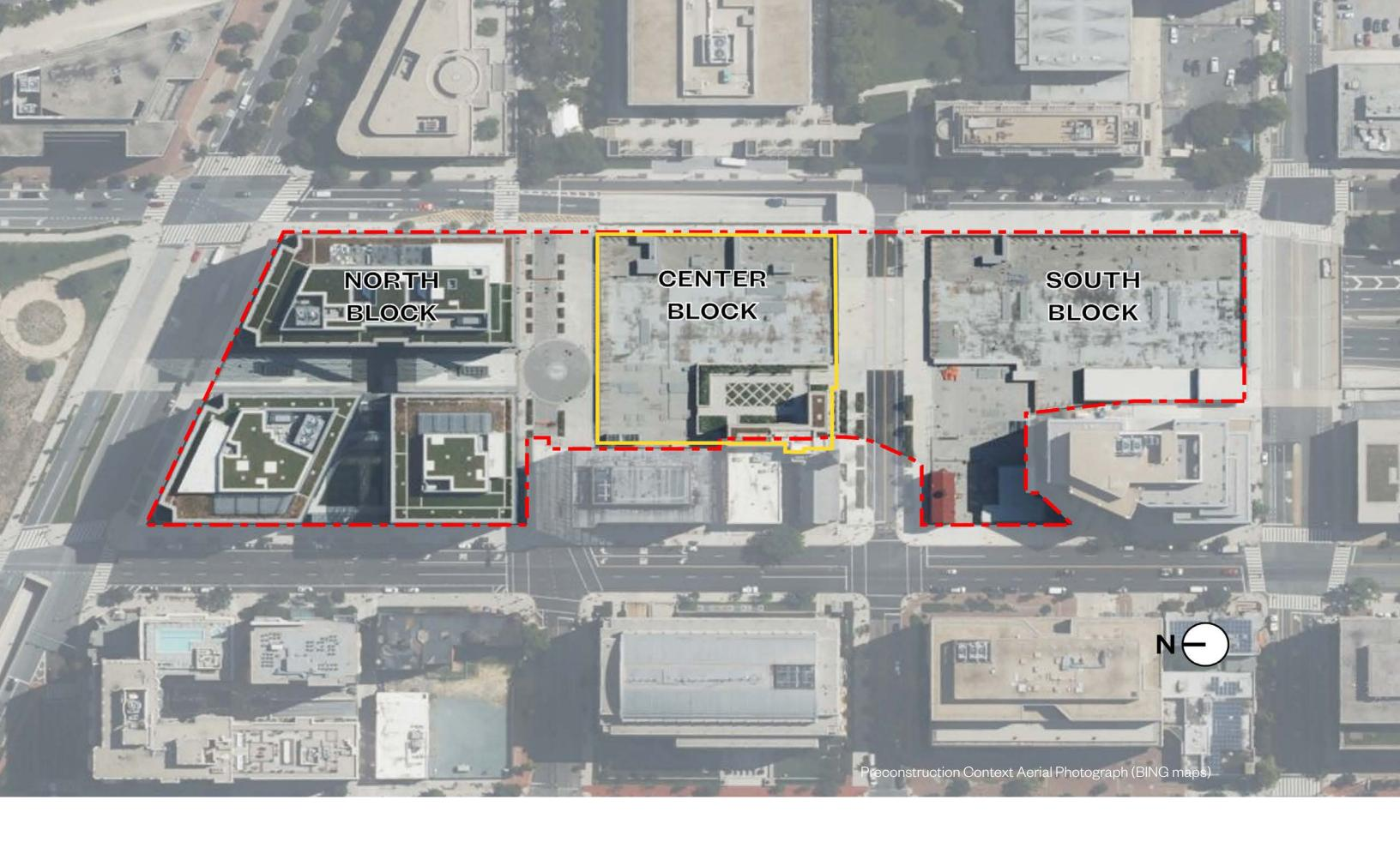
NEW INSTITUTIONAL BUILDING 5 Floors / 50'-00" Bldg. Ht. Area: 12,447 GFA: 4,606 inside property line 7,841 outside property line Existing building in F St. ROW, adjacent to Rectory

MEASURING POINT ELEVATION

PEDESTRIAN ENTRANCE


Excerpt From Approved PUD (08-34)





Capitol Crossing Aerial Photo PUD Stage II Filing: Capitol Crossing III LLC and Capitol Crossing IV LLC: Square 566, Lots 861-862 (part of Record Lot 50)





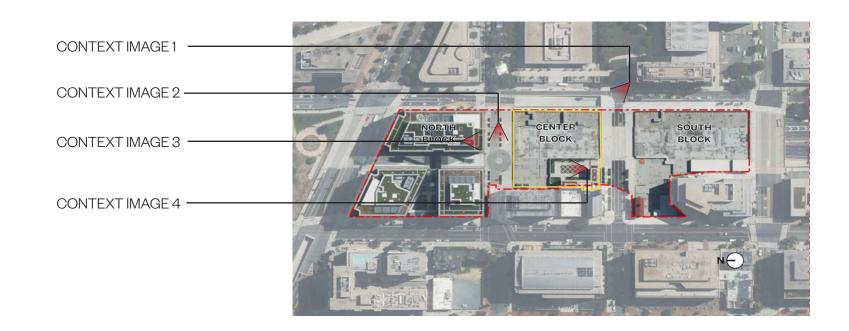


CONTEXT IMAGE 2: FROM G STREET LOOKING WEST

CONTEXT IMAGE 3: FROM NORTH BLOCK LOOKING SOUTH



CONTEXT IMAGE 4: FROM HOLY ROSARY COURTYARD LOOKING NORTH




CONTEXT IMAGE KEY

Capitol Crossing Context Images PUD Stage II Filing: Capitol Crossing III LLC and Capitol Crossing IV LLC: Square 566, Lots 861-862 (part of Record Lot 50)







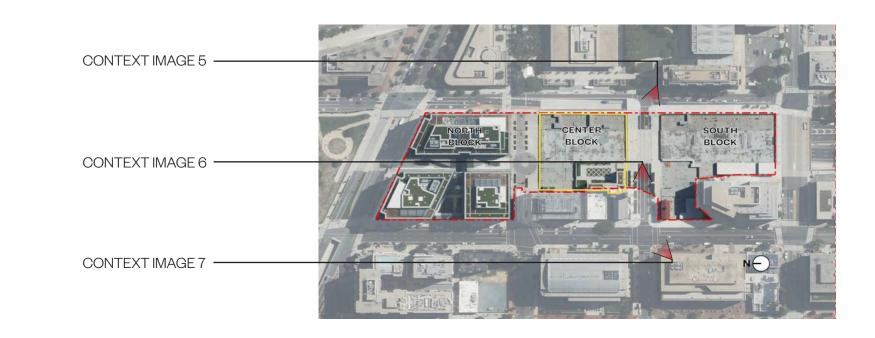
CONTEXT IMAGE 5: FROM SE CORNER OF 2ND AND F LOOKING NORTHWEST



CONTEXT IMAGE 6: FROM F STREET LOOKING WEST



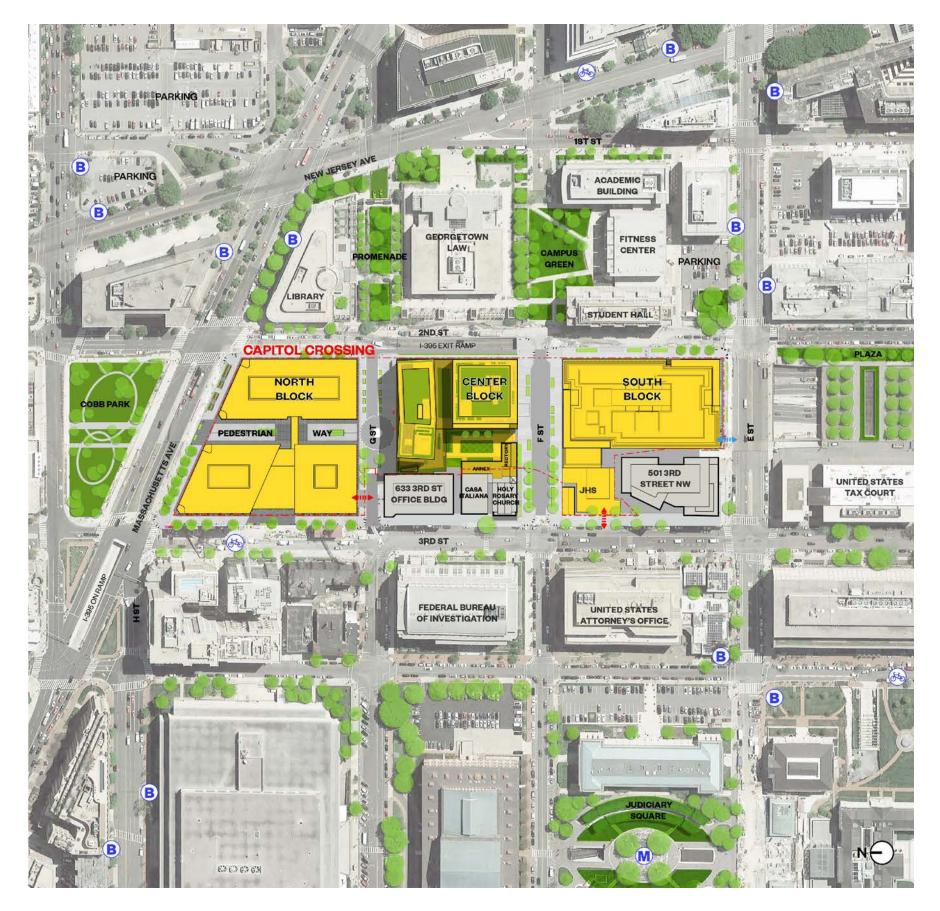
CONTEXT IMAGE 7: FROM SW CORNER OF 3RD AND F LOOKING NORTHEAST



CONTEXT IMAGE KEY

Capitol Crossing Context Images PUD Stage II Filing: Capitol Crossing III LLC and Capitol Crossing IV LLC: Square 566, Lots 861-862 (part of Record Lot 50)





- CAPITOL CROSSING PARKING ENTRANCE
- CAPITOL CROSSING LOADING ENTRANCE
- METRO STOP
- BUS STOP
- BIKESHARE STOP

